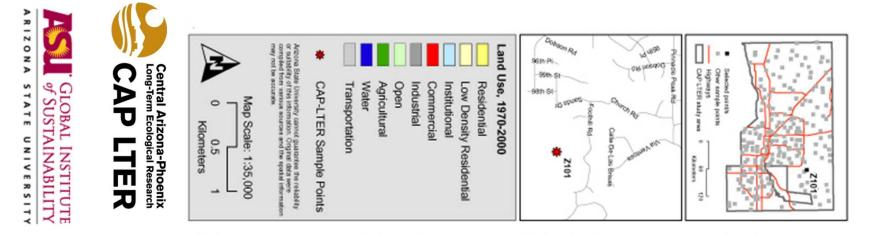
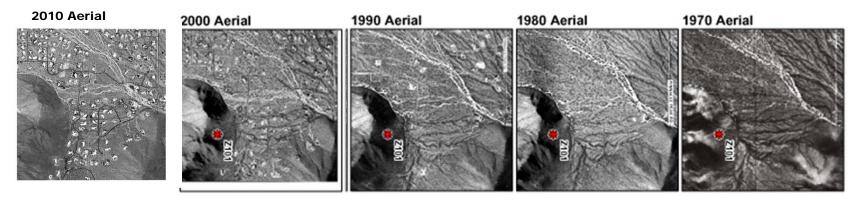
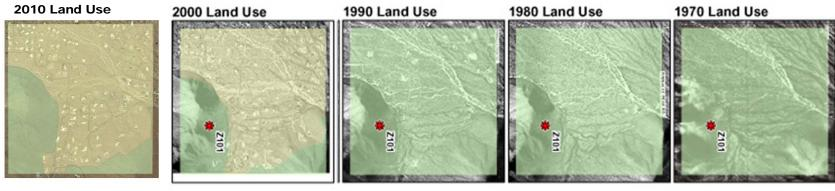
# Historical Aerial Photographs

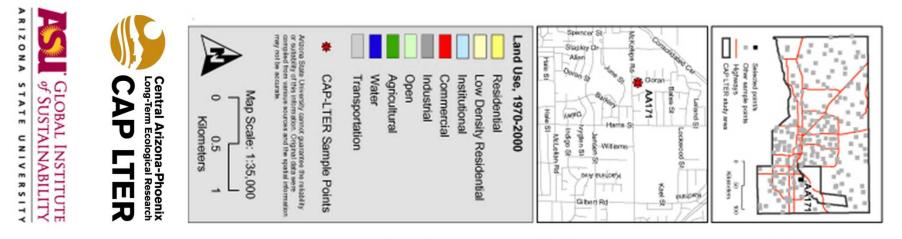
- These slides are aerial photographs taken at 5 different location across the Phoenix metropolitan area.
- Slides 2-6 show the photographs in sequence with associated dates and land use changes. Do not share with students until they have completed the lesson. Students can compare how they categorized the land use vs. a professional geographer

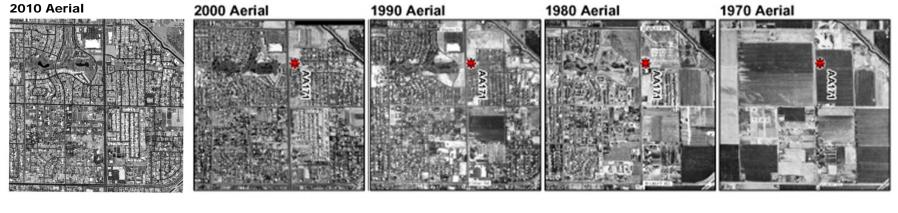






.









2000 Land Use

NA17









1970 Land Use



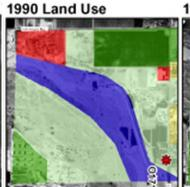




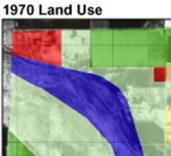
2010 Land Use



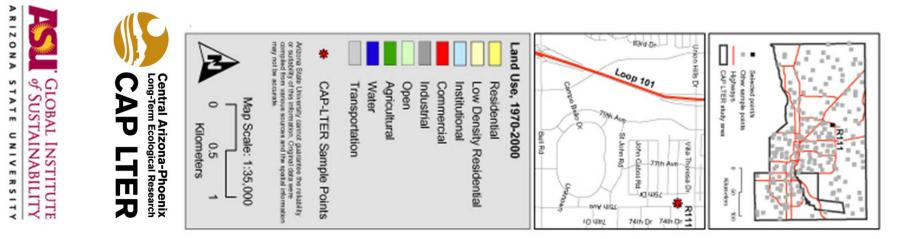








.



2010 Aerial
2000 Aerial
1990 Aerial
1980 Aerial
1970 Aerial

Image: Second April April

2010 Land Use




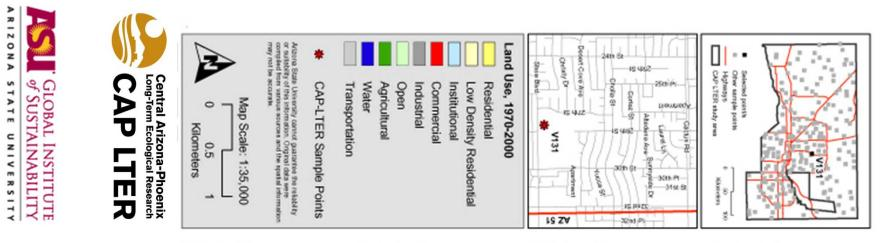







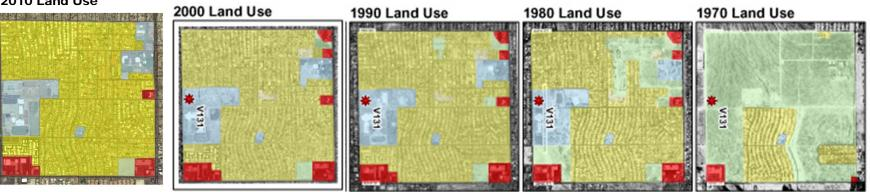
1970 Land Use

































































































#### Union Hills and 75th Ave.





























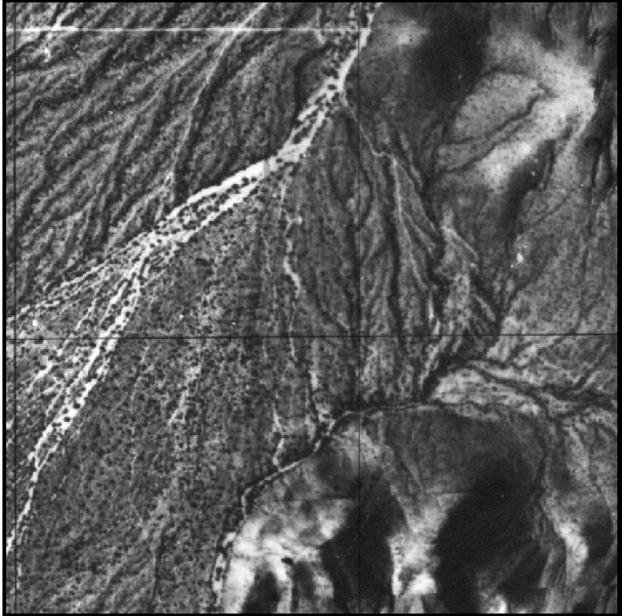








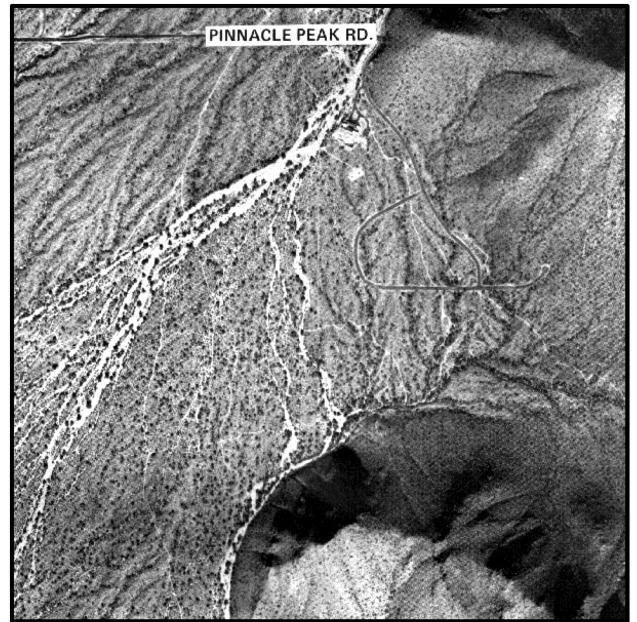
#### Pinnacle Peak Rd and 98th St.







Pinnacle Peak Rd and 98th St.







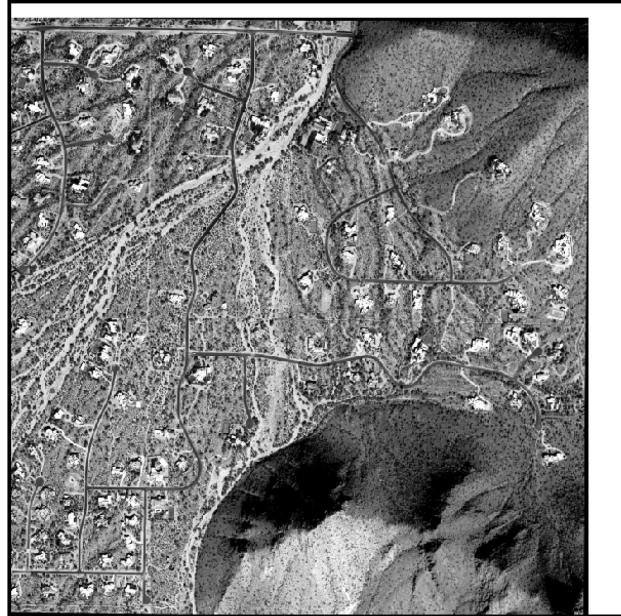
#### Pinnacle Peak Rd and 98th St.







#### Pinnacle Peak Rd. and 98th St.







Pinnacle Peak Rd. and 98<sup>th</sup> St.





